

United Nations Geographic Information Working Group



Objective:



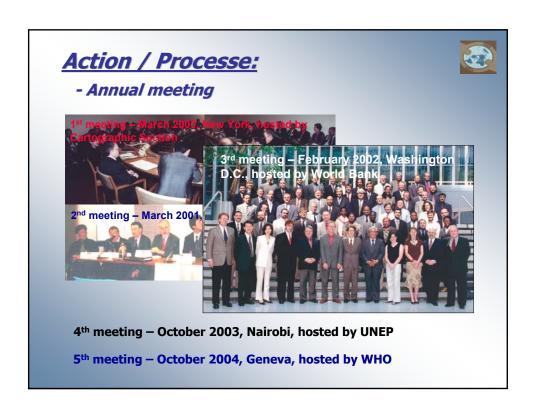
The overarching objective of the UNGIWG is to promote the use of geographic information within the United Nations System and Member States for better decision-making.

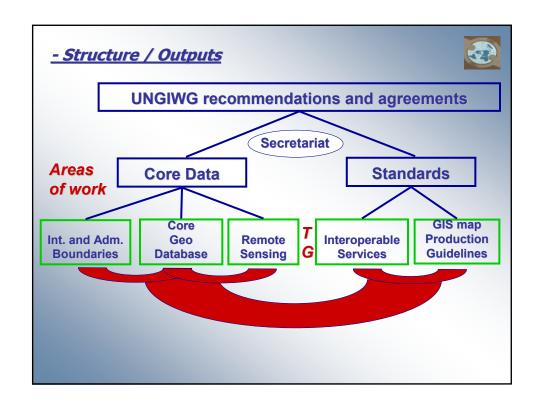
Complete TOR at: Http://www.ungiwg.org


Members:

"An inter-agency group consisting of focal points and professionals working or interested in GI within the UN"

UN/DPKO, UN/DPA, UN/DPI, UN/DESA, UN/DM, UN/OLA, UNMOVIC, UNDP, UN/ESCAP, UN/ECLAC, UN/ECE, UN/ECA, UNOOSA, UNHCR, UN/OCHA, ICAO, UNICEF, UNESCO, FAO, UNODC, WMO, WB, WFP, UNU, UNAIDS, UNOPS, UNITAT, UNCHS, UN/CTBTO, UNFPA, IAEA







SALB Objectives

Initial Objective



Expended Data Set

"Create a redistributable Second Administrative Level Boundaries global data set (SALB) representative of January 2000 to be used with the GIS technology"

1990 - 2003

Characteristics

- 1) Global coverage (concentrating on UN countries)
- 2) Freely redistributable (under copyright)
- 3) Representative of the 1st of January 2000
- 4) Validation by the National mapping Agencies
- 5) Specific coding scheme
- 6) International Border standard
- 7) Use of Metadata standard
- 8) Historic changes database

