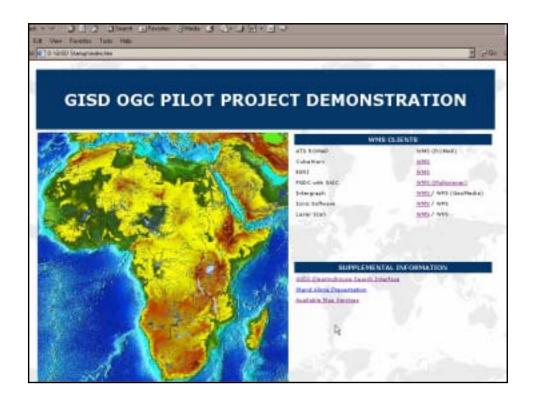
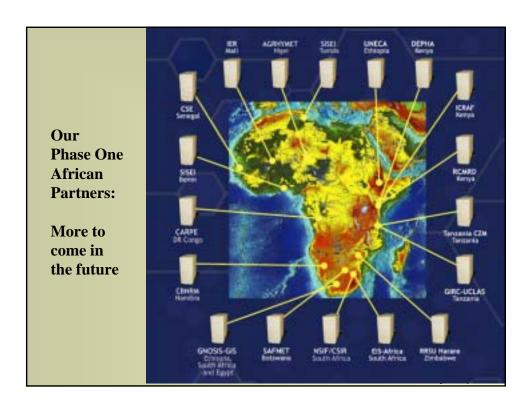


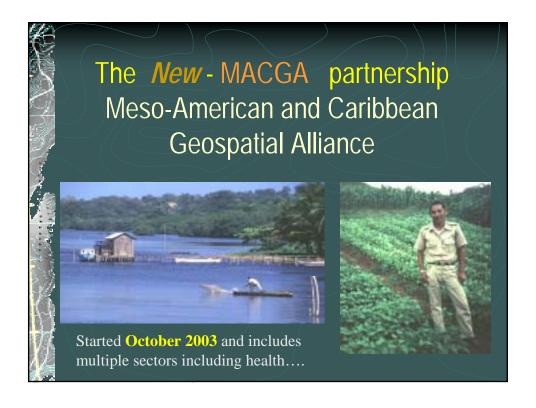
## WSSD - how it has affected my thinking...

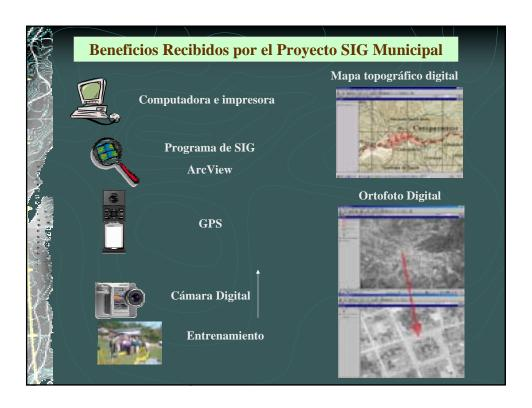
- Who were the global/regional scale "players" in SDI?
- EXAMPLES: OGC, CIESIN, GSDI, MACGA, USGS, UNEP, FAO/Geonetwork, Africover, UNGWIG, CGIAR-CSI, NOAA, Geography One-Stop, ESRI, Natural Resources Canada, State Dept., NAS/NRC, etc....

If you know these acronyms and groups you're privileged in the SDI-world...

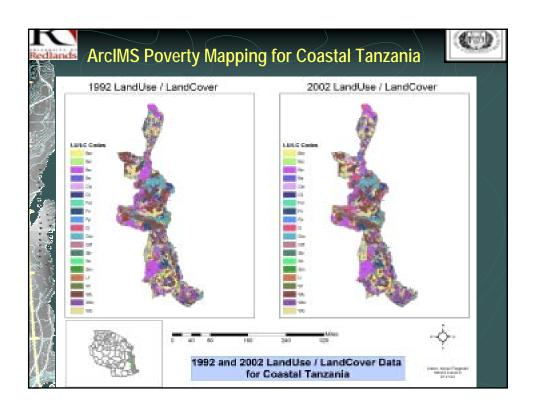
















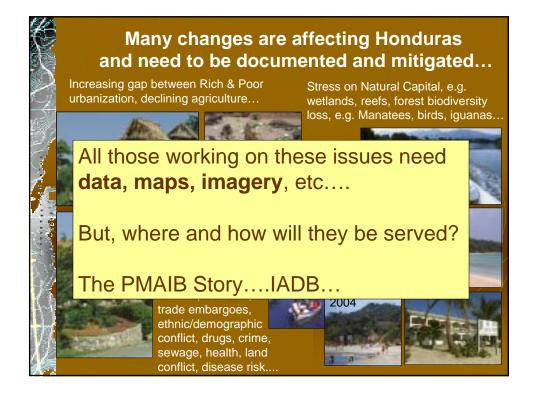
Can science-based information systems linked to Geographic Information & Communications Technologies (Geo-ICT) reach her with realistic solutions that work!



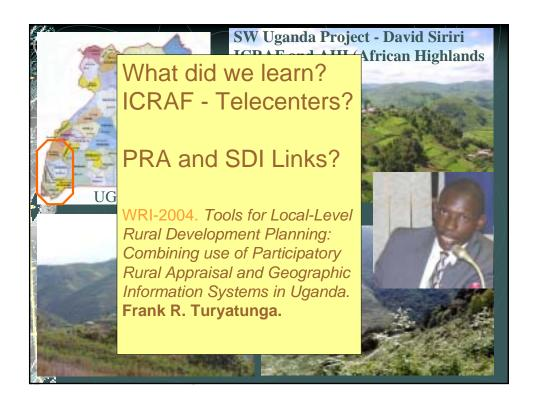
## The *Users* Left behind....so far...

- Local-level users, e.g. land managers and NGOs, community groups, farmers, small business, churches, etc...
- A story from the Bay Islands of Honduras July 2004 (IDB Project and BICA)





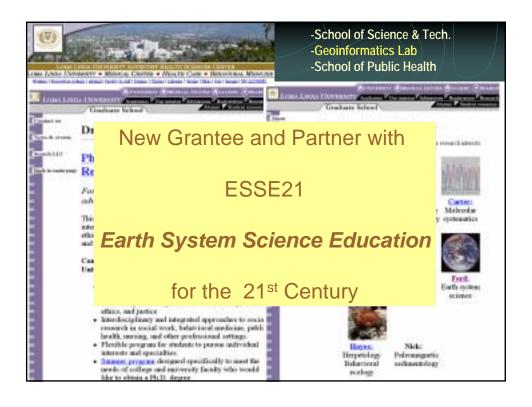


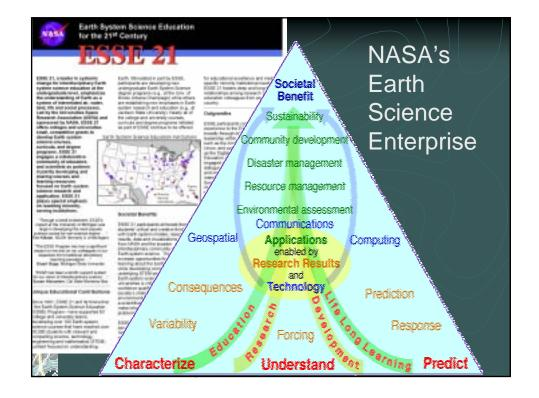


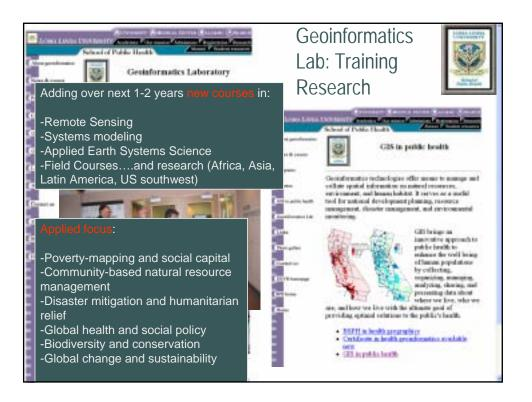


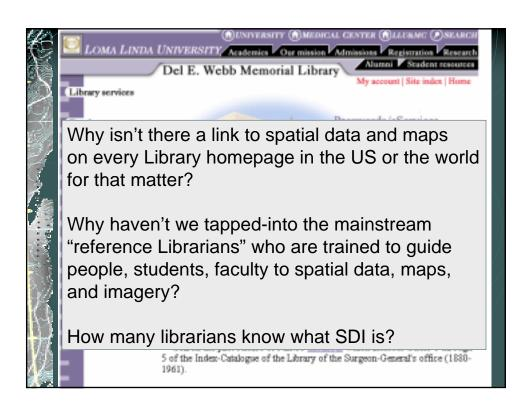
- Academia general student population and the non-GIS savvy faculty, staff, and community users served by universities...
- A story from Loma Linda University...today!













- Resources
- **SInstitutional Support**
- **■Training**
- **™**Better Tools for Specific Applications—including

The challenge: How do we get the health and sustainable development community more involved in the SDI-building process so that both the poor and vulnerable truly benefit as well as decision-makers?

## Thank you... CONTACT:



Email: rford@univ.llu.edu
Tel. 909-558-7507

Work homepage:

http://resweb.llu.edu/rford/

LLU-ESSE21 homepage:

http://resweb.llu.edu/rford/ESSE21/